



Sacramento Central Groundwater Authority

Managing Groundwater Resources in Central Sacramento County

Tel: (916) 874-6851 Fax: (916) 874-5698 scgah2o.saccounty.net

John Woodling Interim Executive Director November 24, 2021

Rob Swartz

California-American Water Company

North American Subbasin Plan Manager Sacramento Groundwater Authority 5620 Birdcage Street, Suite 180

City of Elk Grove

Citrus Heights, CA 95610

City of Folsom

City of Rancho Cordova

City of Sacramento County of Sacramento

Subbasins

Florin Resource Conservation

Dear Mr. Swartz:

District/Elk Grove Water

The purpose of this letter is to document the coordination activities and to summarize our understanding related to the adjacent Groundwater Sustainability Plans (GSPs) covering the South American Subbasin (SASb) and the North American Subbasin (NASb).

Subject: Interbasin Coordination Between North American and South American

Golden State Water Company

Rancho Murieta Community Services District

> Coordination meetings between representatives of the SASb and the NASb occurred on the following days:

Omochumne-Hartnell Water District

February 17, 2021

Sacramento Regional County Sanitation District

March 16, 2021

Agricultural Representative

April 6, 2021

Agricultural-Residential Representative

April 21, 2021

Commercial/Industrial Representative

May 28, 2021

Conservation Landowners

July 27, 2021

Public Agencies/Self-Supplied Representative

Plus additional calls in summer 2021 to coordinate on CoSANA modeling, development of a regional conjunctive use project, development of modeling scenarios, and development of sustainable yield estimates.

At the July 27, 2021 meeting, we discussed the following topics:

- Groundwater flow across our common boundary
- Projected land use changes along our common boundary
- Monitoring network along our common boundary
- Minimum Thresholds (MTs) along the boundary
- How to document our coordination (e.g., letter to include in GSP? something more formal?)

Based on our coordination, the SASb concludes the following with respect to the NASb:

- Current and projected groundwater flow, projected land use changes, and MTs near our common boundary do not appear to impede our respective abilities to achieve our sustainability goals. We are particularly comfortable with the model-related results as we worked together to develop a single model (CoSANA) that encompasses the entirety of our basins.
- 2. The monitoring network along our common boundary is sufficient to detect significant changes that could impact our respective GSPs and we will actively share monitoring information along our common boundary.
- 3. It is currently preferable to document our coordination through this correspondence rather than through a more formal inter-basin agreement.

As noted regarding the above coordination, we have been able to share information to the mutual benefit of each subbasin's GSP development effort and have been able to confirm that the implementation of our respective GSPs will not adversely impact the attainment of our sustainability goals. We have examined findings in each GSP along our boundaries and either confirmed consistency or have agreed to work together during GSP implementation to resolve differences, to the extent they merit such effort.

We recommend a minimum of an annual meeting between our respective GSAs after the completion of each GSP annual report to facilitate the exchange of technical information, coordinate on implementation activities, and to identify and address any emerging trends that may be of concern along our common boundary.

Sincerely,

John Woodling

GSP Manager, South American Subbasin

Yolo Subbasin Groundwater Agency

Groundwater Sustainability Agency

34274 State Highway 16 • Woodland, CA 95695 • 530.662.3211 • www.yologroundwater.org



November 22, 2021

Mr. Rob Swartz North American Subbasin Groundwater Sustainability Plan Manager Sacramento Groundwater Authority 5620 Birdcage Street, Suite 180 Citrus Heights, CA 95610

Emailed: rswartz@rwah2o.org

Mr. Swartz,

Like your letter, this letter documents the coordination activities and summarizes our understanding of the adjacent Groundwater Sustainability Plans (GSPs) covering the and Yolo Subbasin and North American Subbasin (NASb).

Coordination meetings between representatives of the Yolo Subbasin and NASb occurred on the following:

- August 31, 2020
- July 13, 2021
- August 10, 2021

On August 31, 2020, you and I briefly touched based on our individual efforts for developing the Yolo Subbasin and NASb GSPs, respectively. And we outlined a process for coordinating once plan development was further along.

At the July 13, 2021 meeting, we discussed the following topics:

- Groundwater flow across our common boundary
- Projected land use changes along our common boundary
- Monitoring network along our common boundary
- Minimum Thresholds (MTs) along the boundary
- Documentation of coordination efforts

At the August 10, 2021 meeting, our modeling consultants met to discuss technical aspects of our modeling effort, which was necessary because we are using different modeling platforms. Our modeling teams agreed that small differences in boundary flows calculated by the models are immaterial.

Interbasin Coordination Letter Yolo Subbasin to North American Subbasin November 22, 2021

Based on our coordination, the Yolo Subbasin concludes the following related to NASb:

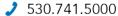
- 1. Current and projected groundwater flow, projected land use changes, and MTs near our common boundary do not appear to impede our respective abilities to achieve our sustainability goals.
- 2. The monitoring network along our common boundary is sufficient to detect significant changes that could impact our respective GSPs and we will actively share monitoring information along our common boundary.
- 3. It is currently preferrable to document our coordination through this correspondence rather than through a more formal interbasin agreement.

As a result of the above coordination, we have shared information to the mutual benefit of each subbasin's GSP development effort and have confirmed that the implementation of our respective GSPs will not adversely impact the attainment of our sustainability goals. We have examined findings in each GSP along our boundaries and either confirmed consistency or have agreed to work together during GSP implementation to resolve differences, to the extent they merit such effort.

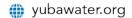
We recommend a minimum of an annual coordination meeting after the completion of each GSP annual report to share information on monitoring results and other implementation activities and to identify and address any emerging trends that may be of concern along our common boundary. Additionally, we will coordinate through quarterly meetings of the Northern California Water Association Groundwater Management Task Force, and Association of California Water Agencies Groundwater Management Committee.

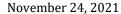
Thank you for being our neighbor,

Kristin Sicke Executive Officer









Rob Swartz North American Subbasin Plan Manager Sacramento Groundwater Authority 5620 Birdcage Street, Suite 180 Citrus Heights, CA 95610

Dear Mr. Swartz:

The purpose of this letter is to document the coordination activities and to summarize our understanding related to the adjacent Groundwater Sustainability Plans (GSPs) covering the North American Subbasin (NASb) and the South Yuba Subbasin.

At our July 22, 2021 meeting, we discussed the following topics:

- Groundwater flow across our common boundary
- Projected land use changes along our common boundary
- Monitoring network along our common boundary
- Minimum Thresholds (MTs) along the boundary
- How to document our coordination (e.g., letter to include in GSP? something more formal?)

Based on our discussion, Yuba Water Agency concludes the following with respect to the North American Subbasin:

- 1. Current and projected groundwater flow, projected land use changes, and MTs near our common boundary do not appear to impede our respective abilities to achieve our sustainability goals.
- 2. The monitoring network along our common boundary is sufficient to detect significant changes that could impact our respective GSPs and we will actively share monitoring information along our common boundary.
- 3. It is currently preferrable to document our coordination through this correspondence rather than through a more formal interbasin agreement.

As a result of the above coordination, we have been able to share information to the mutual benefit of each subbasin's GSP and have been able to confirm that the implementation of our respective GSPs will not adversely impact the attainment of our sustainability goals. We have examined findings in each GSP along our boundaries and either confirmed consistency or have agreed to work together during GSP implementation to resolve differences, to the extent they merit such effort.

We recommend a minimum of an annual coordination meeting after the completion of each GSP annual report to share information on monitoring results and other implementation activities and to identify and address any emerging trends that may be of concern along our common boundary. We will also coordinate through quarterly meetings of the Northern California Water Association Groundwater Management Task Force.

Sincerely,

Scott Matyac

Groundwater Sustainability Plan Manager

Yuba Water Agency

Main Office: 1220 F Street, Marysville, CA 95901

Colgate Power House: 12700 Lake Francis Road, P.O. Box 176, Dobbins, CA 95935



SUTTER COUNTY DEVELOPMENT SERVICES DEPARTMENT

Building Inspection Code Enforcement Engineering/Water Resources Environmental Health Planning Road Maintenance

November 22, 2021

Rob Swartz North American Subbasin Plan Manager Sacramento Groundwater Authority 5620 Birdcage Street, Suite 180 Citrus Heights, CA 95610

Dear Mr. Swartz:

The purpose of this letter is to document the coordination activities and to summarize our understanding related to the adjacent Groundwater Sustainability Plans (GSPs) covering the North American Subbasin (NASb) and the Sutter Subbasin.

At our August 20, 2021 coordination meeting, we discussed the following topics:

- Groundwater flow across our common boundary
- Projected land use changes along our common boundary
- Monitoring network along our common boundary
- Minimum Thresholds (MTs) along the boundary
- How to document our coordination (e.g., letter to include in GSP? something more formal?)

Based on our discussion, the Sutter Subbasin concludes the following with respect to the NASb Subbasin:

- Current and projected groundwater flow, projected land use changes, and MTs near our common boundary do not appear to impede our respective abilities to achieve our sustainability goals.
- 2. The monitoring network along our common boundary is sufficient to detect significant changes that could impact our respective GSPs and we will actively share monitoring information along our common boundary.
- 3. It is currently preferable to document our coordination through this correspondence rather than through a more formal interbasin agreement.

As a result of the above coordination, we have been able to share information to the mutual benefit of each subbasin's GSP and have been able to confirm that the implementation of our respective GSPs will not adversely impact the attainment of our sustainability goals. We have examined findings in each GSP along our boundaries and either confirmed consistency or have agreed to work together during GSP implementation to resolve differences, to the extent they merit such effort.

We recommend a minimum of an annual coordination meeting after the completion of each GSP annual report to share information on monitoring results and other implementation activities and to identify and address any emerging trends that may be of concern along our common boundary.

Sincerely,

Guadalupe Rivera

Sutter County

Groundwater Sustainability Plan Manager

Sutter Subbasin